



Nadine & Sébastien

Hiking trips

Orgaya is a hiking travel agency
specialized in hiking stays
and nature discovery stays
for individuals, groups, schools and businesses

QUALITY CHART:

Our approach is fun and relaxed. We are not looking for performance. We are here to help you discover nature, share our passion and our knowledge acquired during to 25 years of experience in the field of hiking. We are at your disposal to adapt our services to your physical condition and your areas of interest. Our groups are made up of 6 people minimum to 15 people maximum for a professional.

DIFFICULTY CHART:

Level 1: Easy, from 6 years old. Elevation: from 100 to 250 m; Walking time <3 hours; Altitude <2250 m; Portage <3 Kg (backpack of 20 liters max); All types of sports shoes. Easy trails and regular 15 minute hikes.

Level 2: Moderate, from 9 years old. Elevation: from 250 to 500 m; Walking time <4 hours; Altitude <2250 m; Carrying <3 Kg (backpack of 20 liters max); Recommended hiking shoes. Marked trails and regular 30-minute climbs

Level 3: Moderate sportsman, from 12 years Elevation: from 500 to 750 m; Walking time <5h00; Altitude <3000 m; Carrying <5 Kg (backpack of 30 liters max); Obligatory hiking shoes. Mountain trails marked or not and regular climbs of 30 to 60 minutes

Level 4: Sporty. Elevetiaon from 750 to 1000 m; Walking time <6h00; Altitude> 3000 m; Carrying:> at 8 Kg (backpack of 50 liters max); Obligatory hiking shoes. Passage off trails, scree and regular climbs of more than an hour

Level 5: Difficult Elevation > 1000 m; Walking time > 6:00 am; Altitude > 3000 m; Portage: > to 10 Kg (backpack of 60 liters and +); Obligatory hiking shoes. All types of terrain, regular climbs of 2 hours and more.

GUIDED TOURS

Our guides all share the same way of working!

Our stays are supervised by mountain guides with state diplomas, geography, prehistory, ecology and coaching. They speak French, English and Italian

Passionates about the environment that surrounds them, they are there to allow you to discover the nature and history of the sites visited. They are also there to advise you and for your safety. It is for these reasons in direct contact with

WALKING & TREKKING TOURS

Organized trips since your arrival at the airport

A walking holiday is an ideal way to explore a destination in depth and take in its landscapes. From mountains to coastlines to perched villages, you'll get right under the skin of a country.

As well as the planning of the best route, we'll also organise the accommodation, bus transfers and luggage transfers for your trip. So all you need to do is walk and enjoy the journey, knowing we've sorted out the logistics and that we'll show you all what there is to see to fully explore your destination.



FRENCH RIVIERA

Page 5 : Perched villages
Page 6 : Islands and capes

Page 7: Between sea and mountains

PROVENCE

Page 8: From Calanques to Sainte Victoire

Page 9: Grasse and prealps of azur

MERCANTOUR NATIONAL PARK

Page 10: Valley of marvels

ITALY

Page 12 : Cinque terre

Page 13: Cinque terre and portofino Page 14: Perched villages of liguria

Page 15: South tuscany

CORSICA

Page 16: Corsica mountains and sea

Page 17: Girolata and calanques of Piana

Page 18: Grand tour of corsica



BOOKING AND INFORMATIONS:

By phone:

Pierre: 0033.662.438.703

Sébastien: 0033.613.250.182



By email:

sas.orgaya@gmail.com contact@orgaya.com

OUR CUSTOMERS BENEFITS ON ALL OUR STAYS

Family discounts:

10% reduction for children under 15 20% reduction for children under 8

Decreasing prices: 6/10/15 people

Group Discount
1 person at 50% for 16 registrations
1 person free for 30 registrations

GROUP REGISTRATION + 6 PEOPLE

For organizational and availability reasons in hotels, we ask you to register at least 3 months before the departure date.

All of our hiking trips are guaranteed from 6 registrations. From 7 people, choose date!



PERCHED VILLAGES FRENCH RIVIERA

7 DAYS and 6 NIGHTS

FROM 629 €

September to June

INCLUDED:

Pick up at the Menton train station Wine tasting during the welcome drink

Bus public transfers for hikes

Guiding by a patented guide (15 persons per group max.) 4 days and 2 half-days of hiking

Half pension with accommodation in double bed rooms: 2 stars hotel in Menton

Lunches are prepared with local food from Day 2 to Day 6 Dinners are taken at the restaurant from Day 1 to Day 6





Day 1: Welcome in Menton

We welcome you in the early afternoon at the hotel, 150m from the train station and 200m from the the beach. Let's go for a first little walk "City trek of Menton" and welcoming drink with a sea view!

Day 2: On the traces of the Romans

The perched village of Eze is located at the foot of the departmental natural park of the Grande Corniche, Its trails, full of history, give a good idea of the diversity of the Mediterranean vegetation. Discovery (full-day; elevation gain 550m; duration 4 hours) Sport (full-day; 750m;5

Day 3: Port of the Duchy of Savoy
The natural beauty of the bay of Villefranche-sur-mer has been discovered a long time ago but the Duchy of Savoy selected this place for its quiet water and the protection of the Alps. Discovery (100m;duration 4 hours) Sport (150m;5 hours)

Day 4: Feet in the Water! (half-day hike)
The Riviera is a place of huge contrast and change of scene. Along the trail, luxurious villas and concrete leave suddenly place to the most exotic vegetation. Discovery (80m;3 hours) Free afternoon, maybe time to visit Cocteau museum and Carnolès palace in Menton

Day 5: From the Alps to the sea

Perched on a cliff overlooking Menton, Sainte-Agnès is the highest coastal village in Europe. Surely it is a strategic place but from there it is also possible to walk down to the sea. Discovery (elevation gain 150m elevation loss 700m; duration 5 hours) Sport (500m; 6 hours)

Day 6: Panorama on the Riviera

Roca Bruna village The botanic garden of the summits offer a 360° aerial panorama on the sea and Corsica in certain conditions. Here again, the place is full of stories and history. Choose from: Discovery (400m; duration 3.30 hours) Sport (750m; 5 hours)

Day 7: "it's only a au-revoir'

Bréakfast at thé hotel and last walk in the narrow streets of Menton for a bit of shopping or visit. Departure from the hotel at 10am and end of the trip.



Between Nice and Menton at the Italian border, the final and southernmost Alps plunge dramatically into the sea. Imposing mountains and limestone cliffs surround the coast but delightful trails go from the summits to the deep blue water. On the coast or on the balconies connecting the perched villages, wild herbs send bewitching scents ... a hike with public transportation



Hotel ** in the center of Menton / hotel in the village of St-Agnes / restaurant with nice



Level. 2: Moderate / from 9 years old Elevetion: from 250 to 500 m / walk <4h00



Panoramas / Perched villages / The mildest climate in France / Seaside restaurants

FRENCH RIVIERA SEA AND MOUNTAINS

7 DAYS and 6 NIGHTS

FROM 629 €

SEPTEMBER TO JUNE

Pick up at the Menton train station Wine tasting during the welcome drink
Bus public transfers for hikes
Guiding by a patented guide (15 persons max.)
4 days and 2 half-days of hiking
Half pension with accommodation in double bed rooms:
2 stars hotel in Menton
Lunches with local food from Day 2 to Day 6 Dinners at the restaurant from Day 1 to Day 6



Menton area, between Monaco and Italy, is surrounded by imposing summits exceeding 1300m of altitude. Here is the place where Alps plunge into the Mediterranean sea. On the trails along the coast or on the balconies linking the perched villages, you will enjoy the contrast between the limestone cliffs and the blue deep blue water while smelling bewitching scents of the local plants..



Day 1: Welcome drink in Menton

We welcome you in the early afternoon at the hotel, 150m from the train station and 200m from the beach. Let's go for a first little walk "City trek of Menton" and welcoming drink in the evening with a sea view! Night in a 2 star hotel and sea view restaurant in Menton

Day 2: Panorama of the Mediterranean

The botanic garden of the summits offer a 360° aerial panorama on the sea and Corsica in certain conditions. Here again, the place is full of stories and history... Night in a 2 star hotel and sea view restaurant in Menton Choose from: Discovery (elevation gain 400m; walking duration 3.30 hours) Sport (elevation gain 700m; walking duration 5 hours)

Day 3: On the border!

From the village of Castellar, an ancient Roman place, ascent between limestone cliffs and abandonned terraces until the crest between France and Italy is finally reached. Night in a 2 star hotel and sea view restaurant in Menton Discovery (elevation gain 400m; walking duration 4 hours) Sport (elevation gain 700m; walking duration 5 hours)

Day 4: A belvedere on the sea

The Sainte-Agnès village, nested in its rocky cliff, is the perfect starting point to reach the summits around. They are the first mountains of the Alps, turn around and you see the Maures and Esterel on one side, Monte Rosa on another one and maybe Corsica. Night in a mountain hotel and sea view restaurant in Sainte-Agnès village, and luggage transfer. Discovery (450 m - 4 hours) - Sport (750 m - 5 hours)

Day 5: Balconies of the « Mentonnais »

The village of Sainte Agnès will be the start of a historic journey through the perched villages of Gorbio and Roquebrune Cap Martin, we will reach the palaces and castles of the Middle Ages which are the first buildings of these medieval villages with magnificent views of the sea. sea and we will join the beaches of Menton. Night in a 2- star hotel and restaurant overlooking the sea in Menton Discovery (550 m - 4 hours) Sport (750 m - 5 hours)

Day 6: From the Alps to the sea

Castillon opens the doors of the Mentonnais high-country and the summits exceeding 1,300 m of altitude (to 10 km of the littoral!). From these peaks, the view takes you to Corsica and the Ligurian Riviera. Night in a 2 star hotel and sea view restaurant in Menton - Discovery (550 m - 4 hours) - Sport (750 m - 5 hours)

Day 7: « It's only an a see you soon... »
Breakfast at the hotel and last walk in the old streets of Menton for a bit of shopping. Departure from the hotel at 10am and end of the trip





2 * hotel in Menton / Hotel in the highest village in Europe / Alpine refuge



Level. 3: Moderate / from 12 years old Elevation: 500 to 750m / walk < 5h00



Perched villages / The millenary olive tree and lemons / Mentonnaise specialties

ISLANDS AND CAPES OF THE FRENCH RIVIERA

8 DAYS and 7 NIGHTS

FROM 820 €

SEPTEMBER TO JUNE

INCLLIDED .

The organization of the stay, the reservations on sites guiding by a state-licensed guide Bus transfer for round trip 6 days of hiking and 1 half day of hiking Half-board accommodation in double room: Belambra Center 'Les Criques'

Free access to all club equipment. Lunches picnics D2 to D7

Evening meals at the restaurant from the Belambra

Center 'Les Criques' from D1 to D6

2 boat trips Security gear

Liability insurance



Day 1: Welcome in the afternoon

Transfer from Nice airport to your accommodation and check-in. The beach is 50 meters fron your room, in the middle of the Pinede and its sandy beaches.

Day 2: Welcome to the Giens Peninsula
After a rich and varied buffet breakfast, we walk on the coastal path of the peninsula with the view towards the «iles d'Hyères »: Porquerolles, Port-Cros and Levant. The coast is very rocky but some creeks and sandy beaches are perfect for a short break or picnic. (Altitude difference: 200 m - Walking time: 5h00) (No transfer)

Day 3: Peninsula and Cap Sicié

It is the highest cliff of the Var, 331m high, which from the chapel ND du Mai, will allow us to enjoy a panorama of the iles d'Hyeres, Giens, the string of islands that Cassis to Marseille, Cape Canaille and Sainte Baume. At our feet: The port of Toulon and many secret beaches ... (Elevation: 450 m - Walking time: 4h30) (Bus transfer 45 minutes)

Day 4: Porquerolles and the tip of Langoustier

After a short walk we reach our little boat for a 25-minute boat trip to the island of Porquerolles, part of the National Park. Our hike will take us to the Silver beach and to the Langoustier, we will tell you the history as well as the stories, and the splendours of the flora. (Elevation: 200 m - Walking time: 4h30)(No transfer)

Day 5: Port Cros Island

Port-Cros is the heart of the first maritime national park in France, at 45 minutes of boat. The island proposes a large variety of trails and many fortresses. We discover the fauna and the endemic flora of this little island, preserved by artists and writers decades ago. (Elevation: 300 m - Walking time: 5h30) (Bus transfer 15 minutes)

Day 6: Cap Lardier and Cap Taillat

From the sandy beach of Figaro, we walk along the sea and then we reach the Cape Lardier with a panoramic view on this wild and preserved coast a few kilometers away from Saint Tropez. A few more kilometers and we reach an other peninsula, Cape Taillat. (Elevation: 350 m - Walking time: 5h30) (Bus transfer 25 minutes)

Day 7: Esterel and Cap Roux

Complete change of scene in the Esterel! We will walk on the footath of Gaspard the "smuggler". Around us the rock is red, it comes from some very old volcanoes, 250 million years ago. In option we can visit the grotta of Saint Honorat, between history and legend... (Elevation: 500 m-Walking time: 5 hours) (Bus transfer 60 minutes)

Day 8: it's only a « au-revoir »

Breakfast at the hotel and last swim at the beach of the hotel, or shopping in Hyères. Departure from the hotel at 10:00 am and end of stay.

ping in Hyères. Departure from the hotel at 10:00 am and end of stay Option: mini-cruise around the islands.

The geology, landscapes and flora are very diversified in the Riviera between Cannes. The contrast is huge between the red clifs, the blue water and the mediterranean vegetation that brings colors and scents ... But it is also the sandy beaches and creeks along the coast and of course, the many islands and capes.



Mediterranean 2-star hotel Near the beach

Level. 2: Moderate / from 9 years old Elevetion : from 250 to 500 m / walk <4h00

FROM CALANQUES TO SAINTE VICTOIRE

7 DAYS and 6 NIGHTS

FROM 730 €

SEPTEMBER TO JUNE



Professional guide 15 persons maximum per group Bus transfer fou hikes 6 days of hikes and walks Security gear
Professional civil liability insurances
Lunches from Day 2 to Day 7 with local fresh food
Half pension in a 2-stars hotel

A 2 hours crossing by boat



1 « Welcome to La Ciotat >

Pick up at the Ciotat train station.

The arrival will be in the afternoon at the hotel in the charming port of La Ciotat. After the briefing on the trip, we will visit LA Ciotat, its port and the Muget park above the sea and surprising rocks. Duration 2 hours.

Day 2 « From Cassis to calanque d'en Vau »
From Cassis, we will go to the Eastern entrance of the brand new national park of the Calanques. From there, we will discover several wonderful calangues: Port Miou, Port Pin and En- Vau. These three beautiful narrow and deep calangues are the easiest to access.

Walking duration: 4 hours

Day 3 At the heart of the calanques 'Sormiou, Morgiou and Sugiton After breakfast, we will go to Luminy using the Gineste pass thanks to a private transfert. The hikepath starts at the university campus and brings us to the Morgiou and Sormiou calanques and ends at the most intimate one: Sugiton. Walking duration: 5 hours

Day 4 : Traversée La Ciotat - Cassis et le Cap Canaille

After breakfast, we will enjoy a 2-hour boat trip to admire all of the calanques from La Ciotat up to Morgiou. Back in La Ciotat, we will leave for a hike around the heights of Cap Canaille, the european highest maritime cliff, offering panoramic views on the area.

Day 5: La Sainte Baume

After Breakfast, we head to Plan d'Aups. The hike is a 6-hour loop that will allow us to discover the beautiful Sainte Baume massif on the footpaths of Doctor Joseph Pourcel. This passionate man spent more than fifty years to draw and paint the flora of this place.

Walking duration: 5-6 hours

Day 6: Le sentier des 13 contours

This day will be dedicated to a 4 to 5 hours hike to discover the coastline and calanques massif. We will walk up and around the summit of the Calanques, Mount Puget (565m high) where we will have a unique panorama of all the massif and Marseille city.

Day 7 : Sainte Victoire

After check out, a private transfer will bring us to Saint Antonin-sur-Bayon at the bottom of the mountain Sainte Victoire. The hike will start from this point up until the Croix de Provence where a 360° view on Pagnol and Giono's provence awaits us. The journey will end at the parking lot around 5.30 pm. Drop off at the La Ciotat train station

The Provence, all around Marseille, holds uncommon natural mountain range. The simple fact to mention « Les calanques » lets us guess the incomparable spectacle of limestone's whiteness reflected in the Mediterranean blue. As well as « La Sainte Victoire ou la Sainte Baume »

legendaries mountain ranges where a lot of artists lived, fascinated by the beauty fo the scenery. Let's discover Port-Miou, Port Pin, En Vau, Sugiton, Sormiou, Morgiou, Devenson and Figuerolles.



the electron to the second second 3-star hotel in the Huveaune valley / Provencal cooking / Breakfast / Swimming pool



Level. 3: Moderate / from 12 years old Elevation: 500 to 750m / walk <5h00



The magnificent landscapes / The boat cros sing / The old port of Cassi

GRASSE AND PREALPS OF AZUR



Professional guide 15 persons maximum per group Bus transfer fou hikes 6 days of hikes and walks Security gear
Professional civil liability insurances
Lunches from Day 2 to Day 7 with local fresh food
Half pension in a 2-stars hotel A 2 hours crossing by boat





Day 1 Welcome to Grasse

The arrival will be in the afternoon in Grasse in your accommodation. After your installation, we will have a briefing on the trip followed by a drink. Day 2 City Trek of Grasse

Tour of Grasse and its beautiful quartiers: we will use many stairs and hidden narrow streets to discover this very ancient city. The views are magnificent and we will discuss about the stories and the history of Alice de Rotschild, Queen Victoria and Napoleon.

The walk ends up in the city center with a visit of a perfumery.

Elevation 600 meters, walking duration: 5.5 hours

Day 3 The "real" Napoleon road

Starting from the nice village of Saint-Vallier, we will walk on the "real" Napoleon road, a famous page of the French history, which would put an end to the Royalty.

Elevation 580 meters, walking duration: 6 hours

Day 4 Free time or Hike in Esterel

You can spend your day on the Cote d'Azur (Monaco, Antibes, Cannes, Iles de Lerins) or we can organize a cultural visit (village, museum, ...), tourism (Valbonne, Tourrettes-sur-loup, ...) or a completely different hike in the middle of the red rocks of the volcanoes in the Esterel, a balcony above the sea. Swimming at your hotel.

Day 5 The Plateau of Caussols and its bories

We will walk in a typical landscape of this karstic area, full of geological and archaeological sites, inhabited since Neolitic, 6000 years ago. When the sun warms up the cliffs, the big vultures take off and look for food... a superb spectacle for us!

Elevation 600 meters, walking duration: 6 hours

Day 6 Gourdon and the Plateau of Cavillore

Gourdon is one of the most beautiful villages in France. Overlooking the Côte d'Azur, it is known as "the nest of the eagle". During the cold season, the flocks of sheeps spend their days in the grassy fields, well protected by the Patous and the shepherds. In this region, the return of the wolf in the 90's is quite an issue!

Elevation 500 meters, walking duration: 6 hours

Day 7 It's only a au-revoir...

After a last breakfast on the terrace, it is time to make the last pictures and say good-bye. We are quite sure you will love the authenticity of this trip.

Discover Grasse, the world's perfume capital, his history and its particular landscapes. Located 15 kms at the North of Cannes, its atmosphere is very different from the Cote d'Azur. This trip uncovers the charms of the Regional Natural Park of the Prealps d'Azur, a mix of wild fauna, ancient villages and panoramic views towards the Mediterranean Sea



Holiday village/ Provencal cooking / Breakfast / Swimming pool



Level. 2: Moderate / from 9 years old Elevetion: from 250 to 500 m / walk <4h00



Grasse city, the perfumery and the famous visitors / Flora Mediterranean and Alpine

VALLEY OF MARVELS

6 DAYS and 7 NIGHTS

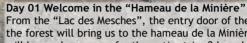
FROM 475 €

JUNE TO OCTOBRE

INCLUDED:

4.5 hiking days and half a day of cultural visit. Guiding by a professional and breveted mountain, groups of 15 persons maximum ransfer of luggages between the gite and the Lake of Mesches

Professional civil liability Insurances Picnics from D2 to D5 Half-pension in refuge and gîte Entries to the Museum of Merveilles



From the "Lac des Mesches", the entry door of the vallée des Merveilles, a trail in the forest will bring us to the hameau de la Minière, a renowned mining village that will be our base camp for the entire trip. 2-hour hike introducing the local flowers and the landscapes designed by the ice of the glaciers.

Duration of effective walking: 2 hours Elevation gain: 75 m. Elevation loss: 0 m

Day 02 The Vale of Hell and its protohistoric shelters

Starting towards the refuge des Merveilles, by going up in the Vale of la Miniere, among lakes and marmots. In the afternoon we visit the first petroglyphs. Dinner and night at the refuge des Merveilles at 2130m of altitude. Duration of effective walking: 5h00 Elevation gain: 650 m mandatory. Elevation: 650 m loss: 0 m.

Day 03 Visit of the valley of Marvels

A complete visit of the site of the Marvels on the archaeological zone called l' Arpette. Discovery of the most famous petroglyphs (Chef de tribu, le sorcier, l'homme aux bras en zigzag etc...). During the afternoon, descent to the hameau de la Miniere.

Duration of effective walking: 6h30 (only 1 backpack for 2 persons for the morning) Elevation gain: 400 m mandatory. Elevation loss: 650 m.

Day 04 Plan Tendasque, the wild plateau

Off the tracks, we will reach an hidden plateau above the valley, well known from the shepherds. From there, in the larches and orchids lives a rich fauna: chamois, ibex, marmots, eagles ... and maybe some traces of the wolves? Duration of effective walking: 4 h Elevation gain: 550 m.

Day 05 The Sacred Path and the Tree of Life

These two famous sites of petroglyphs are part of another vally, the Fontanalba valley. The landscape changes and the rock carvings typology change as well. We'll walk back to the gite by using the Shepherds' trail. A magical day. Duration of effective walking: 6h

Elevation gain: 500 m mandatory. Elevation loss: 800 m

Day 06 The village of Tende and the Museum of Marvels

After a short transfer to Tende (30 minutes), we will visit the very interesting Museum of Marvels, with its tools, weapons, potries and other remainings of the protohistoric human beings. Duration of the visit: 2 hours

Only 30 kilometers from the sea and the French Riviera but the contrast is huge! 6 days visiting this astonishing area, protected as an historical monument since 1989, part of Mercantour National Park. Wildflowers, fauna and 40 000 ancient rock carvings with their myths and legends are waiting for you

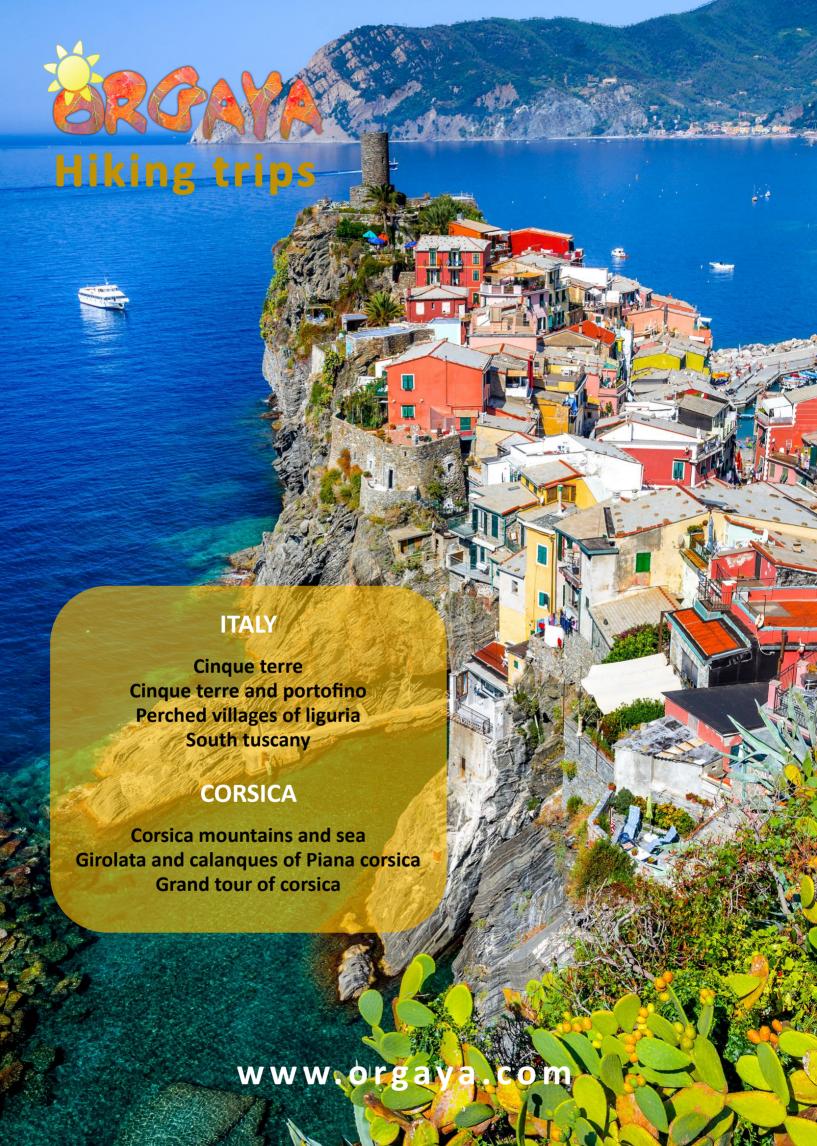


4 nights in a gîte / 1 night in a refuge / family kitchen / sunny terrace



Level. 3: Moderate / from 12 years old Elevation: 500 to 750m / walk <5h00

Magnificent landscapes / Fauna and flora 5000 years of history / Archaeological tour



CINQUE TERRE

6 DAYS and 5 NIGHTS

FROM 635 €

SEPTEMBER TO JUNE

INCLUDED:

Welcome drink and wine tasting
Professional guide (French: Accompagnateur Moyenne
Montagne), 15 persons maximum per group
5 days and a half of hikes and walks Security gear

Professional civil liability insurances
Half pension in 2-stars hotel in double rooms
Lunches from Day 2 to Day 5 with local fresh food
1 special dinner at restaurant for last day: local sea food All rail transfers to reach the hikes

1 boat trip, 1 hour and 30 minutes



Day 1: Welcome to Liguria

We organize your transfer to Levanto.

The afternoon is spent visiting the old town, the seaside, the shops, the rich history of this charming city.

Difficulty: walking time 2 hours and 30 minutes

Welcome drink with wine tasting and briefing on the trip during the evening.

Day 2: Monterosso and the Giant

Departure by foot from the hotel. We will walk in the shade of the oaks with stunning views on the seaside to reach the crest « Punta di Mesco ». From there we have a panoramic view on the entire Cinque Terre. After the descent, we reach Monterosso, main village of the Cinque Terre, positioned in the center of a natural gulf and famous for its wide and white sandy beach. We will spend time visiting the old town, churches and fortresses.

Difficulty: walking time 6 hours, elevation gain 500 m

Day 3: The Cinque Terre Traverse

We cross the National Park through the wineyards and coastal paths.

The hike starts in the fishermen village of Riomaggiore, place of the famous Via del Amore, and we will reach the little village of Corniglia, located on a crest and dominating the sea.

Visit of the village and shopping and return by train to Levanto (15 minutes). Difficulty: walking time 4 hours, elevation gain 400 m.

Day 4: Madone di Soviore and Vernazza

After having reached Monterosso by train, we will ascend on a very old pilgrim path towards the Sancturay of Madone de Soviore, the oldest of Liguria! Lunch under the old oaks and italian coffee. Easy afternoon with a descent towards Vernazza, maybe the nicest village of the Cinque Terre. Visit, free time and maybe swimming. Difficulty: walking time 4 hours, elevation gain 500 m
Day 5: Riomaggiore - Portovenere

This is the longest hike of the trip, the trail connects the southern village of Riomaggiore to Portovenere, a cape at the entrance of the Gulf of Poets, also part of the UNESCO world heritage list. The panoramic views on the Palmaria and Tino islands are amazing. After a visit of the old town, you will return to Levanto by boat and enjoy the view of the villages from the sea.

Difficulty: walking time 5 hours 30 minutes, elevation gain 600 m Dinner in a famous restaurant in Levanto with lots of local sea food!

Day 6: See you...

As usual, we'll have a nice breakfast at the hotel followed by some shopping in the pedestrian streets of Levanto. We will advise the best shops for local food and wine. We'll say good bye after a picture on the beach.

End of the trip at 11:30AM and transfer to the airport.

Historic, spectacular, colorful villages overlooking the Mediterranean Sea, nestled between rocky reliefs and steep cliffs. Terraced hillsides with vineyards, parts of the UNESCO world heritage list, This is the Cinque Terre



Typical Ligurian villa / Local products / Close to the sandy beach



Level. 3: Moderate / from 12 years old Elevation : 500 to 750m / walk <5h00



The scenic routes / The boat trip / Color and aroma of the recipes

www.orgaya.com

CINQUE TERRE & PORTOFINO

7 DAYS and 6 NIGHTS FROM 770 € SEPTEMBER TO JUNE

INCLUDED:

Velcome drink and wine tasting Professional guide (French: Accompagnateur Moyenne Montagne), 15 persons maximum per group 6 days of hikes and walks Security gear Professional civil liability insurances Half pension in 2-stars hotel in double rooms Lunches from Day 2 to Day 6 with local fresh food 1 special dinner at restaurant for last day: local sea food All rail transfers to reach the hikes 2 boat trips, 2 hours and 30 minutes





Day 1: Welcome to Liguria

We organize your transfer to Levanto.

The afternoon is spent visiting the old town, the seaside, the shops, the rich history of this charming city.

Difficulty: walking time 2 hours and 30 minutes

Welcome drink with wine tasting and briefing on the trip during the evening.

Day 2: Monterosso and the Giant

Departure by foot from the hotel. We will walk in the shade of the oaks with stunning views on the seaside to reach the crest « Punta di Mesco ». From there we have a panoramic view on the entire Cinque Terre. After the descent, we reach Monterosso, main village of the Cinque Terre, positioned in the center of a natural gulf and famous for its wide and white sandy beach. We will spend time visiting the old town, churches and fortresses.

Day 3: The Cinque Terre Traverse

We cross the National Park through the wineyards and coastal paths.

The hike starts in the fishermen village of Riomaggiore, place of the famous Via del Amore, and we will reach the little village of Corniglia, located on a crest and dominating the sea.

Visit of the village and shopping and return by train to Levanto (15 minutes).

Day 4: The Italian St-Tropez » Portofino

40 minutes away from the Cinque Terre is the charming fishing village of Portofino. From there it is an easy walk to reach the exceptional bay of San Fruttuoso, a paradise that can be reached only by sea or foot. Apart from its beauty, it is famous for its ancient Benedictine monastery and the Christ of the Abbyss. A boat will bring us back to Santa Margherita.

Day 5: Madone di Soviore and Vernazza

After having reached Monterosso by train, we will ascend on a very old pilgrim path towards the Sancturay of Madone de Soviore, the oldest of Liguria! Lunch under the old oaks and italian coffee. Easy afternoon with a descent towards Vernazza, maybe the nicest village of the Cinque Terre. Visit, free time and maybe swimming.

Day 6: Riomaggiore - Portovenere

This is the longest hike of the trip, the trail connects the southern village of Riomaggiore to Portovenere, a cape at the entrance of the Gulf of Poets, also part of the UNESCO world heritage list. The panoramic views on the Palmaria and Tino islands are amazing. After a visit of the old town, you will return to Levanto by boat and enjoy the view of the villages from the sea. Dinner in a famous restaurant in Levanto with lots of local sea food!

Day 7: See you...

As usual, we'll have a nice breakfast at the hotel followed by some shopping in the pedestrian streets of Levanto. We will advise the best shops for local food and wine. We'll say good bye after a picture on the beach.

End of the trip at 11:30AM and transfer to the airport.





6 nights in a 2-star hotel / Restaurants / 200 m from the beach / Local products



Level. 3: Moderate / from 12 years old Elevation: 500 to 750m / walk < 5h00



The unique panoramas / villages 2 boat crossings / The restaurant

PERCHED VILLAGES OF LIGURIA

8 DAYS and 7 NIGHTS FROM **890** €

SPRING and AUTUMN

Professional guide (French: Accompagnateur Moyenne Montagne), 15 persons maximum per group 6 days and a half of hikes and walks Bus transfer Round trip (Airport and hikes) Security gea

Professional civil liability insurances Lunches from Day 2 to Day 7 with local fresh food Half pension in 3-stars hotel

Wine at the restaurants, 1 bottle for 4 persons 1 wine tasting and farewell drink 1 entry to the 3D movie theater in Dolceacqua



Located at the foot of the Ligurian Alps and a few kilometers from the Mediterranean sea, the valleys of Argentina and Nervia host on their south faces some romantic and medieval perched villages. Those authentic hamlets look like they were in Middle-age, with farms, stone and vineyards were the Rossese wine is harvested. Above the grapes, on a summit at 2000m high, the statue of the Redentore is protecting the inhabitants. You will enjoy the beaches of the Riviera to make a jump in the Mediterranean Sea.



We welcome you at Nice airport in the early afternoon and we have a short transfer to Italy to reach the fortified village of Dolceacqua (1 hour). Then transfer to your hotel after the visit (10 minutes).

The medieval village, the 3D movie theater and the wine tasting

2 hours of walking through the history of Dolceaqua and its medieval architecture.

Day 2: The Principality of Seborgha

Seborgha is a small medieval village, 500 meters above Bordighera. Pope Gregory declared Seborgha a Principality of the Holy Roman Empire in 1079 and its inhabitants choose their own Prince. We'll visit the village and reach the crest that leads to the summit of the Black Mountain. Our reward is a panoramic view of the Ligurian coast. On a clear day it is possible to observe Corsica.

Day 3: Feet in the Water! (half-day hike) "Possible swimming"

A complete change of scene and a huge contrast: after a short transfer to the French Riviera, we will walk along the sea. Luxurious villas and concrete leave suddenly place to the most exotic vegetation.

Free afternoon, or cultural visits to old city in Menton

Day 4: Perched villages of Nervia valley

4 medieval villages in 1 day: Dolceacqua, Isolabona, Apricale, Perinaldo 6 hours of hike through history and panoramic views on the Italian Riviera. From Dolceaqua, we'll reach 4 perched medieval villages.

Day 5 : San Remo Cycling "Possible swimming"

After a huge breakfast, we head towards San Remo, the capital town of the Italian Riviera of Flowers (50 minutes). In the morning, we visit the old town and you will have free time in the market and the shops. After a picnic by the sea, we propose you to ride a bike or a Rosalie (pedal car) on the bike path that runs along the seaside, the "dolce vita". Bike ride: 30 m vertical drop / 3 hours / 15 km

Day 6: Romantic Liguria "Possible swimming"

Morning: From the village of Cervo, overlooking the sea like a deer with its horns, you will cross the Forest Park Cervo and we will join the sea for a swim and a picnic on the beach.

Afternoon: Visit of the cave of Toirano which presents an exceptional interest, as well from the geological and geomorphological point of view as palaeontological and prehistoric. It is one of the most interesting and beautiful geological sites in the Southern Alps (2 hours visit)

Day 7: Rivers of Rocchetta Nervina "Possible swimming"

Close to the hotel is Rochetta Nervina, a tiny medieval village with narrow streets and small piazzzas, surrounded by woods and olive groves, dominating two beautiful rivers, Rio Barbaira and Rio Oggia.

Day 8: it's only an «au revoir»

End of stay and transfer to Nice airport according to the time of your flight.





Lago Bin Hotel / Swimming pool and solarium / Typical and gourmet restaurant




Level. 3: Moderate / from 12 years old Elevation: 500 to 750m / walk <5h00

Picturesque villages / Contrast between sea and mountains / Wilderness

SOUTH TUSCANY

8 DAYS and 7 NIGHTS FROM 920 € Spring and autumn

Professional guide, 15 persons maximum per group 7 days of hikes and walks
Bus Transfer for hikes from Siena to Siena Welcome drink A wine tasting to Montalcino Duomo Museum and the Torre del Mangia in Siena A dinner in a restaurant in old Siena The insurances in civil liability The lunches of D2 to D7 half board in hotel 3 ***





Day 1: Welcome in Siena

After your transfer to Siena and a quick check-in at the hotel, we have a first glance to Siena. We start to know each others during the aperitivo and the briefing of the trip. Siena visit: 2.30 hours.

Day 2: City trek in Siena and San quirico d'Orcia

The day is spent among the city medieval alleys and greatest monuments like II Duomo, La torre del mangia and il Palio. You will have the time to do some shopping before heading towards San Quirico d'Orcia, designated a UNESCO world heritage site. Difficulty: 50 meters of elevation
Transfer from Siena to San Quirico d'Orcia by bus (Included in the price)

Day 3 : Rocca d'Orcia - Bagno Vignoni - San Quirico d'Orcia

A day on the footpaths of the pilgrims, on the large tracks of the Val d'Orcia. Do not forget your swim-suite and towel because you will be able to have a relaxing bath in the exceptional village of Bagno Vignoni and the hot waters of the Parco dei Mulini.Difficulty: 300m of elevation

Day 4: San Quirico - Cipressi

A magical day among the typical and picturesques landscapes of Tuscany, a walk among the cipresses and the beautiful farmhouses.

Difficulty: 300m of elevation Walking time: 4 hours Day 5 : San Quirico - Pienza

3 hours hike towards Pienza. A city rebuilt in the XVth century to be closer to he

humanism spirit of the Renaissance. Difficulty: 500m of elevation

Accomodation: 3 stars hotel in San Quirico d'Orcia.

Day 6: Pienza - Montechiello - Montepulciano.

We will hike for about 5 hours to find ourselves in one of the most famous Tuscany's scenery.

Cultural visits: the fortress village named Montechiello and Montepulciano city.

Difficulty: 400m of elevation Day 7: Montalcino-San Quirico

Visit of Montalcino and wine tasting of one of the most famous wins of Tuscany, the Brunello. Easy walk among the fields and wineyards to reach San Quirico and the hotel by foot. Walking time: 4 hours Difficulty: 300m of elevation Transfer by bus (Included in the price)

Day 8: « it's only a au-revoir..

We will say goodbye after the breakfast. We advise you to visit two more medieval cities on the way back: Monteriggioni or San Gimignano.

From the Etruscans to the Renaissance, Tuscany is possibly the greatest repository of art in the world, but not only. You will walk along the Francigena, a pilgrim road between England and Rome. You will see Siena, one of the Italy's loveliest medieval city and its famous piazza II Campo. Pienza, the city of Pope Pius II is waiting for you, as well as the greatest wines of Tuscany: Montepulciano and Montalcino



3 star hotel / swimming pool / Isolated in nature close to San Quirico D'Orcia



Level. 1 /2: Moderate / from 8 years old Elevetion: from 250 to 500 m / walk <4h00



Unesco Heritage / Great Italian wines / Campaign as far as the eye can see

CORSICA **MOUNTAINS AND SEA** 8 DAYS and 7 NIGHTS FROM 945 € JUNE TO OCTOBER

Trip organization and reservations
Professional guide (French : Accompagnateur moyenne
Montagne), 15 persons maximum per group
Minibus transfers Boat trip in the Scandola Reserve 2-star hotel and half-board from D2 to D7 10AM Security gear Les assurances en responsabilité civile Picnics from D2 to D7 Professional civil liability insurances





Day 1 « Welcome in Corsica »

We welcome you in Ajaccio in the afternoon. Depending on your arrival time, we might be able to visit the little village of Cargese. Otherwise we'll head directly to our hotel in the Gulf of Porto on the coastal road. First pictures!

Day 2 Capu d'Ortu and Calangues of Piana

Short transfer to the village of Piana (20 minutes) and hike towards the Capu d'Ortu and the Bocca di Piazza. The views on the Gulf of Porto and the Calanques are magnificent. Optional: Capu Rossu (easier walk).

Walking duration: 5 hours / 13 km, elevation: 750 m.

Day 3 Capu San Petru

Transfer to the village of Ota: 8 km / 15 minutes. The trail « Tra mare e monti » is overlooking the gulf of Porto. It leads to Capu San Petru, a fabulous rocky belvedere. Durng our descent to Ota, we'll see the houses of the shepherds. Walking duration: 5 hours / 13 km, elevation: 750 m. Day 4 The Natural Reserve of Scandola

We embark on a small boat to visit the reserve, which is not accessible by car. The boat will stop us in Girolata, a beautiful fishermen's village. Return by « the trail

of the postman », a lovely hike and stunning views. Walking duration: 4 hours / 8 km, elevation: 400 m

Day 5 Aitone and the Spelunca gorges
Hiking: Evisa is a picturesque hill village, surrounded by the Aitone Forest and mountains. We will walk 2 hours among the old Laricio pines and chestnut trees, near a beautiful river, natural pools and on a Genoese arched bridge. In option: Gorges of Spelunca. Walking duration: 5.5 hours/ 15 km, elevation: 500 m

Day 6 Corte and the Restonica gorges

The road is magnificent, surrounded by giant cliffs and above the river. The hike reaches the famous lakes of Melo and Capitello, sources of the river Restonica and maybe to the breach of Capitello, highest point of the trip 2100m. You will admire the highest summits of Corsica: Monte Rotondo and Monte Cinto. Walking duration: 5 hours / 9 km, elevation: 800 m.

Day 7 Gorges of Tavignano and Alzo Plateau

Bus transfer to the Gorges: 8 km / 15 minutes

The Gorges are an impressive valley cut into the various rocks of this part of the island and leads up to the high planes of Lac de Nino and the Alzo plateau at 1650 mètres of altitude. The best thing about Tavignano is that it is very narrow, thus it is wild and with no road.

Walking duration: 6.5 hours / 18 km, elevation: 850 m Day 8 Vizzavona road and Ajaccio

For the last day we'll use the nice road to the Vizzavona pass and maybe we'll have time to visit the « Waterfall of the English» (1h15mn walk, 4 km). Around noon, depending on your departure flight, we should be at the airport of Ajaccio, end of trip!

This program brings you to two of most famous landscapes of Corsica: the Gulf of Porto and the Corte region, at the heart of the island of Beauty.

Piana and Scandola are the jewels of the Gulf, preserved and protected, they offer spectacular views on red sculpted rocks, crystal water and Genoese towers.

Corte is the spiritual capital of Corsica, in the middle of the mountains. Restonica and Tavignano gorges, carved in the granite, propose fantastic hikes and it is hard not to make a break in the numerous natural pools along the trail.



2 star hotel / comfortable



Level. 3: Moderate / from 12 years old Elevation: 500 to 750m / walk <5h00



The Restonica and Tavignano gorges / The wonderful villages and Corsican gastronomy

GIROLATA AND CALANQUES OF PIANA CORSICA

7 DAYS ET 6NIGHTS

FROM **815** €

Spring and autumn



INCLUDED:

Trip organization and reservations

Professional guide (French : Accompagnateur moyenne Montagne), 15 persons maximum per group

Minibus transfers

Boat trip in the Scandola Reserve

5 days of hikes and 2 days of bus Transfer

2-star hotel and half-board from D2 to D7 10AM

Security gear

Picnics from D2 to D6

Professional civil liability insurance

Day 1 Welcome in Ajaccio

We welcome you at the airport and we organize the transfer to the hotel in Porto.

Accomodation: 2-star Hotel in Porto (seaside)

Day 2 Capu Rossu

We transfer to the village of Piana for a visit and a hike towards Capu Rossu and Genoese tower of Thurgiu. The panoramic views on the gulf of Porto and Ca-

Hanques of Piana are stunning. Night at the hotel.
Walking duration: 3 hours / 8 km, elevation: 200 m
Accomodation: 2-star Hotel in Porto (seaside)
Day 3 Calanques of Piana

Beautiful hike among the volcanic red rocks, the porphyry. The hard rock has been

sculpted by the wind and sea to create a natural work of art. Walking duration: 4 hours / 12 km, elevation: 500 m.

Accomodation: 2-star Hotel in Porto (seaside)

Day 4 The Natural Reserve of Scandola

Transfer to Porto where we embark on a small boat to visit the reserve, which is not accessible by car. The boat will stop us in Girolata, a beautiful fishermen's

village. Return by foot with a lovely hike and stunning views. Walking duration: 3.5 hours / 8 km, elevation: 400 m Accomodation: 2-star Hotel in Porto (seaside)

Day 5 Aitone and the Spelunca gorges

We transfer inland from Porto to the picturesque hill village of Evisa, surrounded by the Aitone Forest and mountains. We will walk 2 hours among the old Laricio pines and chestnut trees, near a beautiful river, natural pools and on a Genoese arched bridge. Return at the hotel in the end of the afternoon.

Walking duration: 4 hours/ 10 km, elevation: 400 m

Accomodation: 2-star Hotel in Porto (seaside)

Day 6 Capu San Petru

The walk passes by a crest and pine forests to the Capu San Petru. The views across the Gulf of Porto are spectacular. The hike finishes in Ota, a small village

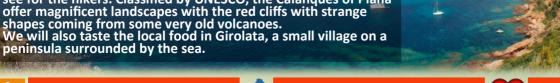
with old stoner houses, flowers and chestnut trees. Walking duration: 5.5 hours/35 km, elevation: 100 m

Accomodation: 2-star Hotel in Porto (seaside)

Day 7 It is only a au-revoir

Transfer to the airport of Ajaccio.

Gulf of Porto is maybe one of the nicest place of Corsica, the island of beauty or Kalliste like the greeks used to call it. Cliffs, mountains, beaches, volcanic rocks and gorges ... there is a lot to see for the hikers. Classified by UNESCO, the Calanques of Piana offer magnificent landscapes wild the red cliffs with strange





Hotel accommodation ** / Close to the beach



Level. 2: Moderate / from 9 years old Elevetion: from 250 to 500 m / walk <4h00



Wonderful villages and Corsican gastronomy Sea and mountains in the maquis

GRAND TOUR OF CORSICA



INCLUDED:

Trip organization and reservations Professional guide 15 persons maximum per group Bus transport with fuel costs and parking A local touristic guide for Corte and Patrimonio Tickets for the archaelogical sites of Cucuruzzu and Capula

Boat trip to the beach of Lotu (D2, hiking) Boat trip in Cape Corse (D3, excursion), Boat trip in the Reserve of the Scandola 11 hiking days or 11 days of tourism 10 days of tourism

Security gear Professional civil liability insurances Picnics from D2 to D11



We welcome you at the airport and we organize the transfer to the hotel in Porto Bus transfer to Porto with a stop in Ajaccio and Cargese

Day 02 The Natural Reserve of Scandola

we embark on a small boat to Girolata, a beautiful fishermen's village. Return by « the trail of the postman », a lovely hike and stunning views.

Day 03 Calangues of Piana

hike towards Capu Rossu and the Genoese tower of Thurgiu. The panoramic views on the gulf of Porto and Calanques of Piana are stunning. In option, a more difficult walk: Capu d'Ortu

Day 04 Aitone and the Spelunca gorges

Evisa is a picturesque hill village, surrounded by the Aitone Forest and mountains. We will walk among the old Laricio pines and chestnut trees, near a beautiful river, natural pools and on a Genoese arched bridge.

Day 05 Calvi and Rousse Island

Transfer by bus from Porto to Calvi (2,5 hours) and crossing of the region known as "La Balagne". 2 hours visit with the Citadel and meal at the restaurant (salad and platter of cold cuts)

Day 06 Gulf of Saint-Florent and Agriates desert

Arrival by boat to beach of Lotu. The Agriates desert is a wild and preserved peninsula, with sandy beaches and turquoise water, covered with dense Mediterranean maquis.

Day 07 Nonza - the jewel of the Cape Corse

Nonza is a medieval village situated on an impressive location, perched atop sheer cliffs that plunge up to 100 meters to the sea below.

Day 8 Castagniccia « Mare e Monti

Hike in the Castagniccia area, among the wild and most ancient chestnut (castagnu in Corsican) forests of the island We'll reach the isolated village of Pedicroce near the source of Orezza.

Day 09 Corte and the Restonica Gorges

The hike reaches the famous lakes of Melo and Capitello, sources of the river Restonica.

Day 10 Bavella's needles and Cucuruzzu

the Bavella Needles are ideally situated in the Regional Nature Park of Corsica, with their impressive shapes and colours, ranging from red to grey and covered with immense forests. One of the nicest hikes is the "trou de la Bombe".

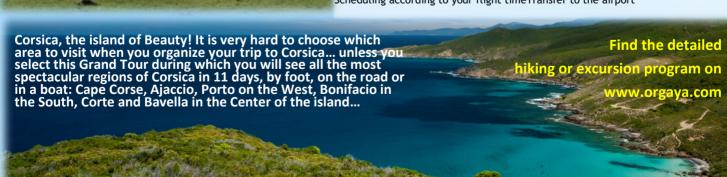
Day 11 Bonifacio, Sentiers des douaniers or Lavezzi islands

From Bonifacio, this very unusual hike starts at the Aragon stairs and reaches Capo Pertusat, 4 kilometers later. The views on the cliffs and the town are stunning and sometimes Sardegna and Lavezzi islands can be observed.

Day 12 Figari or Ajaccio Airport

Bus transfer to Ajaccio airport: 65 km / 1h30

Scheduling according to your flight timeTransfer to the airport





Night in a 2-star hotel / Restaurant every evening / private bus



Level. 3: Moderate / from 12 years old Elevation : 500 to 750m / walk <5h00



Boat crossings / Flora / From mountain to sea / hilltop villages



General conditions of sale for day activities and stays

"Stavs or trips"

Reference to the law of July 13, 1992 in application of article 31 of law n 92.645, decrees published in the OJ of June 17, 1994, governing the relationships between tour operators and their customers

Registration for one of our programs implies acceptance of the general conditions of sale governing relations between travel agencies and their customers, as well as acceptance of our specific conditions. Any registration form must be accompanied by a deposit of 30% of the total price of the stay. The invoice sent in return for payment of this deposit will serve as confirmation of registration. The balance must be paid at least 21 days before departure without appeal from us. A receipt will not be sent when payment is made, we reserve the right to cancel the reservation who has not paid the balance of their registration within these deadlines and this without compensation. Any registration made less than 21 days before departure must be accompanied by payment of the total amount of the stay.

SAS ORGAYA acts as agent for carriers, innkeepers, hoteliers etc., and cannot be held responsible for delays, thefts, accidents... beyond our control.

If the outward and return dates of the trip are changed, due to a disruption of air transport, at the airport of embarkation or during the trip, we can in no way be held responsible, and will ask you to participate in actual addition nal costs incurred (hotels, meals, transfers, telephone costs, etc.), SAS ORGAYA cannot replace the failures of an airline company. Furthermore, the rules of international transport do not make the airlines responsible for any delays. It is your responsability, in case of connecting flights, to make sure you have enough time, and the more time the further your destination. SAS ORGAYA acting as an intermediary between, on the one hand the customer, and on the other hand the service providers (carriers, hoteliers, charterers, local agencies, shipping managers...), cannot be confused with those- which, in any event, retain their own responsibility.

For any cancellation before the dates (scales sonne bizarre dans le contexte) below, your deposit will be refunded with the exception of €75 per person for cancellation fees (refundable by cancellation insurance, under conditions). The insurance reimburses these cancellation fees subject to acceptance of your file. Then, the following conditions apply for the cancellation fees: SAS ORGAYA: Special sales conditions 2020

Stays without flights:

Over 61 days: Package of € 75 per participant. From 60 to 31 days: 15% of the amount of the trip.

From 30 to 21 days: 35% of the amount of the trip.

From 20 to 14 days: 50% of the amount of the trip. From 13 to 7 days: 75% of the amount of the trip.

Less than 7 days before departure: 100% of the amount of the trip.

Stavs with flights:

Given the booking conditions set by the airlines for certain types of flight (flights at promotional rates), any cancellation of a participant, upon registration, is subject to payment. Whatever the delay between cancellation and the scheduled departure date, the price of the plane ticket is due. It will be retained on the deposit paid and you will be invoiced for any additional costs. In some cases, these costs may be covered by your cancellation insurance. We invite you to be attentive to your insurance contracts.

To avoid these cancellation costs, we strongly recommend that you take out cancellation insurance.

SAS ORGAYA reserves the right to cancel a departure due to an insufficient number of participants, which will occur no later than 21 days before the departure date. Participants will be reimbursed in full for the sums paid, but may in no case claim any compensation other than the reimbursement of these sums. However, if all the participants agree, the trip can be maintained at an additional price calculated as accurately as possible. You will be informed at least 21 days before departure. Any trip interrupted or shortened by a participant, for whatever reason, does not give rise to any refund. Adverse weather conditions are not a valid reason for cancellation. Other causes of cancellation, linked to a local risk situation (political, health, climatic conditions, natural disaster ...), can occur at any time. In all these cases, the participants registered are fully reimbursed, but cannot claim any compensation.

Trip interruption: Any voluntary interruption on your part does not give rise to any refund. This is also valid in case of an exclusion decided by your guide (see Responsibility section). In case of cancellation on our part, participants will be notified at the latest 15 days before departure. They will be fully reimbursed without being able to claim compensation.

Formalities: The information given on our technical sheets concerning police, customs and vaccine formalities must be checked, as well as the connections (rail, air, etc.) which are given for information only, and cannot engage our responsibility. It is notably the responsibility of each participant to ensure before departure that they are in order with the police, customs and health formalities (passport, visa, vaccination certificate, recommended vac cines), and to comply with these formalities during travel.

Risks: Any physical activity or trip involves a risk, however small it may be. Each participant is aware of this and assumes it with full knowledge of the facts, and undertakes not to hold responsible for any accidents that may occur, SAS ORGAYA, accompanying persons or various service providers. This also applies to beneficiaries and any member of the family. Each participant must comply with the rules of caution and safety given by the guide. SAS ORGAYA cannot be held responsible for accidents which would be due to the imprudence of a member of the group and reserves the right to exclude from the stay, at any time, a person whose behavior can be considered as compromising safety or the well-being of the group. As such, the guide remains the sole judge on the ground. No compensation would then be due.

BAGGAGE

They remain permanently under your responsibility. Your luggage can be transported by rudimentary means (back of mules, roof rack on vehicules), they can undergo damage. We will in no case be able to investigate complaints on this subject. However, out of professionalism, we implement the means necessary to best protect your luggage. Follow the advice of Mountain Guides in choosing the quality of your luggage. Your luggage must respect the weight of 20 kg maximum (weight of luggage to be confirmed by the airlines). Keep your valuables with you

For certain stays, you will be asked for a medical certificate indicating that you are not contraindicated to hiking. This particular request will be notified in the technical sheet.

Each participant must have individual liability insurance. At registration we offer additional travel insurance. This insurance represents a percentage of the price of the stay (on request). It covers the reimbursement of the cancellation costs retained by us, in the cases and under the conditions appearing on the contract.

It also covers the costs of assistance and repatriation. You must be insured for this risk. If you do not subscribe to this insurance, we will ask you for a copy of your contract, with the coverages included and the assistance call number. A copy of the insurance contract will be attached to the registration confirmation

Unless otherwise indicated in the technical sheet, they include from the meeting point to the dispersing point: the costs of organization, supervision and training, transport, accommodation and food. They do not include insurance, personal expenses (drinks, tips, etc.) and transportation to the meeting point.

Family and group conditions: The minimum registration age is mentioned on the technical sheet. 15% reduction for children under 12, 10% for 12 to 16 years old. Beyond 16 years the price is considered as for adults.

Depending on the weather, snow conditions, level of participants or unforeseen events, and in particular if security requires, we reserve the right to modify the program or the itinerary without the participants being able to

Each participant must comply with the rules of caution and safety given by the guide. The latter reserves the right to exclude at any time a person whose behavior could be considered to compromise the safety and well-being of the rest of the group.

DISPUTES

Any dispute resulting from the above conditions is the responsibility of the Commercial Court of Nice. (France)

The general data protection regulation (GDPR), which applies from May 25, 2018, aims to allow everyone to control the use of their personal data. We do not transmit personal data and do not distribute name lists on the Internet or any other medium of global transmission (social networks in particular). However, the execution of the travel services subscribed by the Customer requires the collection by SAS ORGAYA of certain personal data of the Customer transmitted by the agency, in particular those relating to the identity and passport number of each traveler and the transfer of this data outside the European Union to providers and / or authorities located in the Customer's destination countries. The collection and transfer of this information is necessary for the performance of the services. In accordance with the data-processing law and freedoms of January 6, 1978, the Customer has a right of access, rectification and deletion of the personal data concerning him on simple written request.

ORGANIZATION / RESERVATION

ORGAYA:

Representatives: Mr YAGO Sébastien & Nadine Seasal Headquarters: LE CLOS ST PAUL BAT A 10 avenue Général de Gaulle 06500 Gorbio Administrative & logistics office: CICA building 3513 route du Mont Gros - 06500 Castellar SIRET N°: 792721 27600014 / APE CODE 8551Z / N



SAS ORGAYA

LE CLOS ST PAUL BAT A

10 AVENUE GENERAL DE GAULLE

06500 GORBIO

FRANCE

Travel operators: IM006130019 - Atout France

Financial Guarantee: 100 000 € COVEA

CAPITAL: 5 000 €

SIRET number: 792721 27600014; APE CODE 8551Z

N° DDJS: 00698ED0262 INSURANCE CONTRACT CPR PERSONAL ACCIDENTS N° 5 630 300

LEGAL DEFENSE CONTRACT N°N 4,629,505

REPATRIATION ASSISTANCE: N ° 5,630,300 SNAM / PROTOCOL 582,177

RCP: SNAM MUTUELLES DU MANS - Oullins (69) n ° 107 282 450



www.orgaya.com